


GROUND LEVEL PLAN - EL +16,78

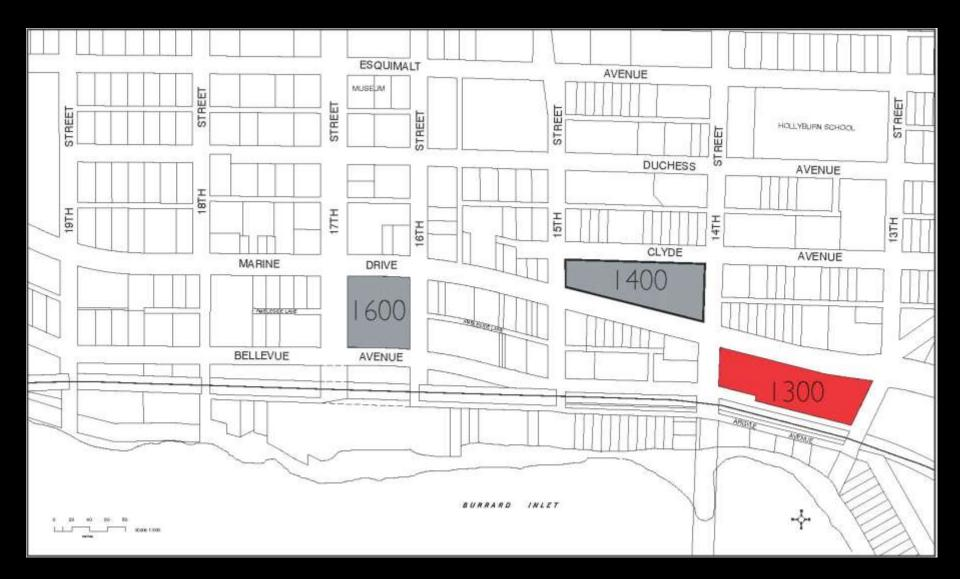






OCP Policy Highlights

- Reinforce the role of Ambleside as West Vancouver's Town Centre.
- Integrate Strategies for the Village Centre, Arts and Culture, Ambleside Park and the Agryle Waterfront.
- Assist in the development of a business improvement area program with the local business community to promote the area and encourage an attractive mix of retail and services.
- Strengthen the connections between the waterfront and the Village Centre, with increased cultural and recreational activity and stronger functional links.
- Consider buildings over four storeys on three special sites along Marine Drive – 1300 block south, 1400 block north and 1600 block south.































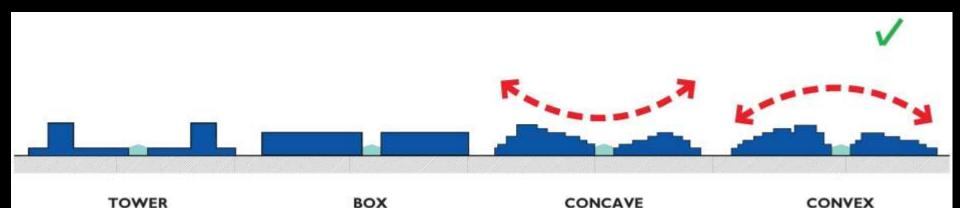












- Not in keeping with the Ambleside neighbourhood character
- Not supported by a majority of the public
- Not in keeping with the Ambleside Village Centre Strategy in terms of Build Form and Design Guildelines
- Huge shadow impact on surrounding streets
- · Negatively impact on scale
- Lessen shadow impact on surrounding streets
- Enhance pedestrian experience lowered height along the street
- An extension of vertical park-like setting generated by a terracing form

































STREET PARKING

	PROPOSED	EXISTING	
14TH STREET		8	
BELLEVUE AVENUE	(4 WHEEL CHAIR ACCESSIBLE)	24	
	37	32	



MADENHAIR TREE
LANDSCAPE AT
GROUND LEVEL

100° = 112°

1300 Stock Marine Drive South West Vercoover

PRINCIPAL MORESTAN

L1.00






VETTINA LANDENS RINGRO EXCANDINGA, CO




MARINE DRIVE : EXISTING



48 AMBLESIDE WATERFRONT



MARINE DRIVE : EXISTING









13TH STREET: GATEWAY TO AMBLESIDE

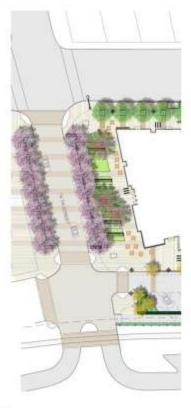
12th Street is an important gateway to the 1260 Block. On the Marine Brise corrier, the Suidiling Interes & Clim to provide architectural partiance). Oroweron a proposing to dedicate a 1,200 of unit at street level to the Artists for Kida Trust for rait education and exhibition, addicarronarity uses.

13th Street borders Ambleside Park and functions as a major access multifor podestrians and vehicles. An "in-only" vehicular entry is located on this street to provide access to underground parking and locating.

WHEN THEY WAS THE







14TH STREET: ARTS & CULTURE LINK

This landscape improvements for 14th street are aimed at treating the street as a flexible, observable as an emission with the adjacent buildings. The vehicular lands could occasionally be closed to traffic allowing use of the artire street and adjacent sidewides for markets, sitely fairs, author extensionally large markets, which is the property of the property o

Art installations at the north and south corters highlight the gateways to the project, while special pacing, trees in grates, sighting, and movable seating increases the aspeal and insafe character.

Rows of Japanese Cherry trees (Prusus servaluted define the street edge and offer seasons) color. Leven parells set between the baselt paring bands private landscape character while maintaining walkability and floatible uses. The curb-lass street edge incorporates the City's standard banding of a double new of each bruckboast stone. Bollands define webscape civilities.

Within the vehicular area, paying consists of light and dark permeable chicrate paiers. Type A and B, matching the City's standard. On the selection of City's recommended baset prompt bands are also utilized bot in a regular pottern that relates to the balloing sitizen and façalis. The booking sitizen estands across estimatar and pedestrian opasies, unifying the consister as a lingle orbit open space.







LEATERA ROW NAME AND LESS OF THE PARTY OF TH

AMBLENCE WATERFRIDAT PUBLIC REALM



TYPICAL USE OF STREET DURING WEEK DAYS







CONCERT - VEHICULAR TRAFFIC CLOSED

HARDSCAPE LEGEND

PROPOSED

CURB BANDING - DOUBLE ROW OF RED BRICK/BASALT STONE NARROW PAVERS.

STEPSTONE INC., LIGHT COLOR TBD

PERMEABLE CONCRETE PAVERS, TYPE A -TO MATCH STANDARD TYPE USED BY THE CITY, LIGHT COLOR TBD

PERMEABLE CONCRETE PAVERS, TYPE B -TO MATCH STANDARD TYPE USED BY THE CITY, DARK COLOR TBD

BASALT PAVERS, TO MATCH CITY STANDARD

COLORED CONCRETE BAND, SAND BLAST FINISH, COLOR TBD

CONCRETE PAVING, GREY, SAND BLAST FINISH, SAW OUT JOINTS

LAWN

-

GRANITE BENCH

GRANITE BOULDERS/BENCH

WATER FEATURE WITH SCULPTURAL BOULDERS SCULPTURAL BOULDERS

F TREE GRATES

CITY STANDARD

BRICKS AT BOULEVARD EDGE

BRICK AND BASALT PAVERS BANDS



CONCRETE UNIT PAVERS



PERMEABLE UNIT PAVERS

WEIGHORN

0









1389 Block Market Drive Scott


CANDISCAPIL AT GROUND LEVEL

10-808


L1.00



14TH STREET: EXISTING



44 AMBLESIDE WATERFRONT











ARGYLE AVENUE

MID-BLOCK CONNECTOR

The central Dataria often an appealing new location for carls, seating, and social pathering. The overhead canapp provides sheller between the west and east buildings, while the paving patient scribnase past the edge of the caroop to reinforce north-south patienties circulation and connection. The open quality of the space attentive visual connections from Marine Drive to the occan on the boath side. At the boothern and of the Dataria at Batienus Avenus, a small segmented plans offers a location for a segarate event space featuring an art installation.

Soulatoral granite beautions, granite benches, and linear glanting and fountian etements whitein the contral plaza, in Phase 1, the linear barries from "bar" will high bit define a temporary edge that encloses the space until the Phase 2 eastern building is constructed. Earlogy frees at the south and north carried of Valsura bree. (Cercistry)turn japonicum! that are incated to frame the view and offer shade and failed.

Careful design has allowed us to grade the galleria from Marine Drive to Bellevue Avenue without storia.






SERVICE STREET

PARK BONAL WEST WARDSLIVER

PROCESSO SAMPRAMESSO



MID-BLOCK : EXISTING





















SAM JUST, CH



BELLEVUE AVENUE: EXISTING



60 AMBLESIDE WATERFRONT



