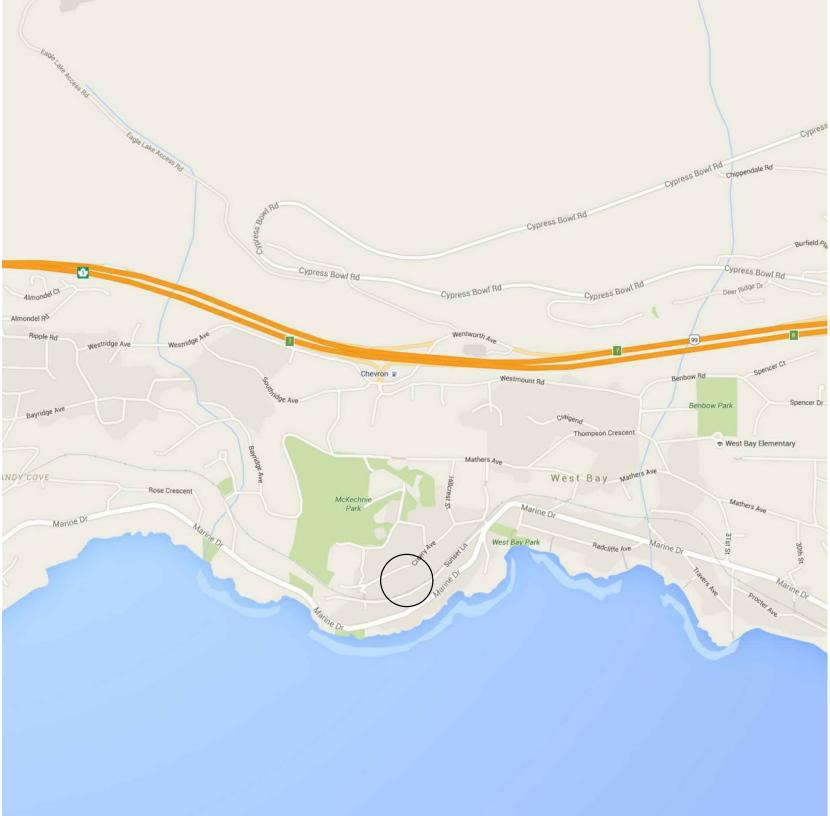

2016-10-07 **ISSUED FOR SUBDIVISION PERMIT**



MCKECHNIE/CREERY AVENUE WEST VANCOUVER, BC



Civil Engineers & Project Managers SUITE 200-901 16TH ST WEST, NORTH VANCOUVER BC, V7P1R2 PH: 604-987-9070 WEBSITE: www.creus.ca

PROJECT:

CLIENT:

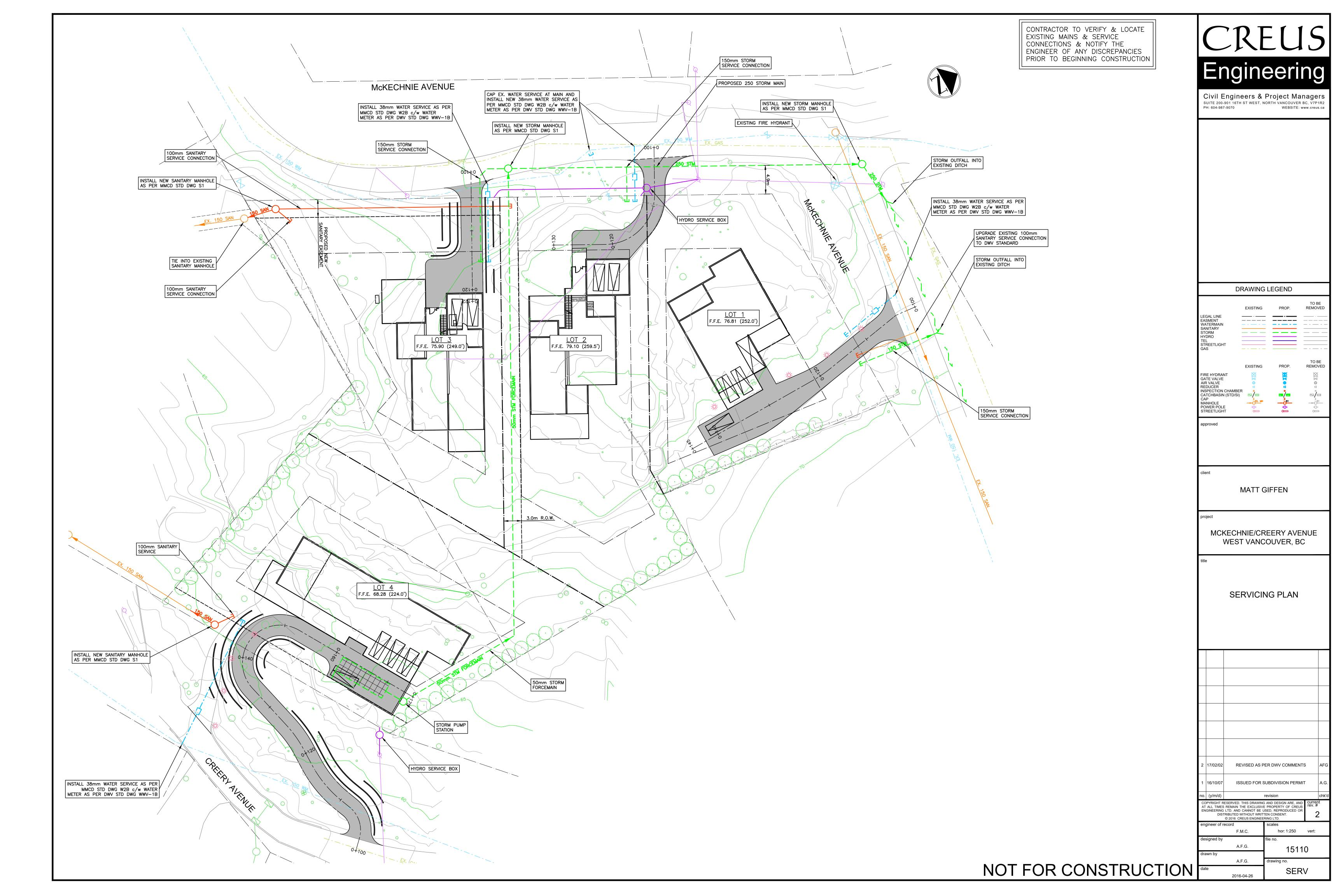
MATT GIFFEN

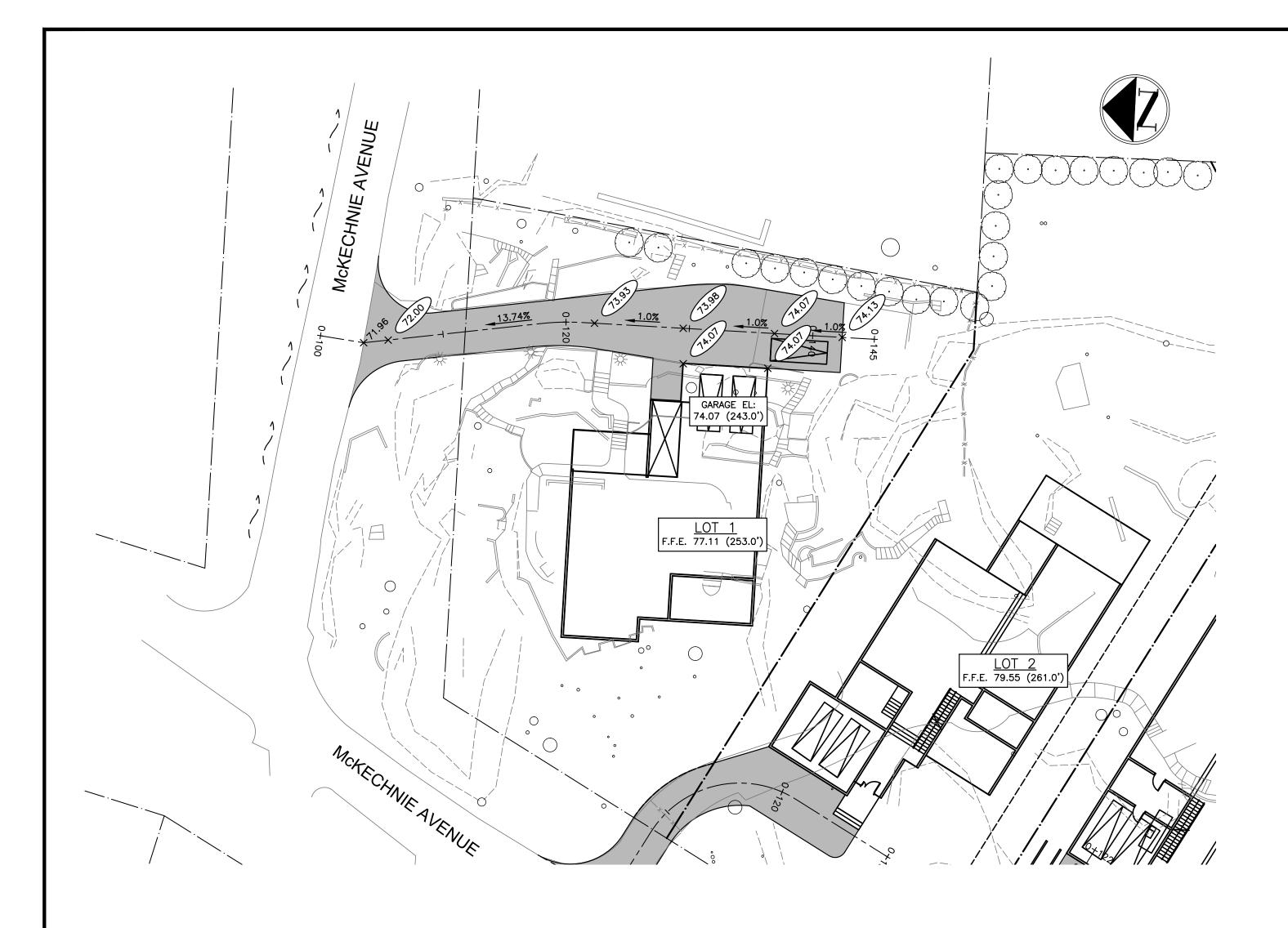
Sheet List Table			
KEY	KEY PLAN	-%%U	
SERV	SERVICING PLAN	%%U	
R-1	ROADWORKS	LOT 1 DRIVEWAY	
R-2	ROADWORKS	LOT 2 & 3 DRIVEWAY	
R-3	ROADWORKS	LOT 4 DRIVEWAY	

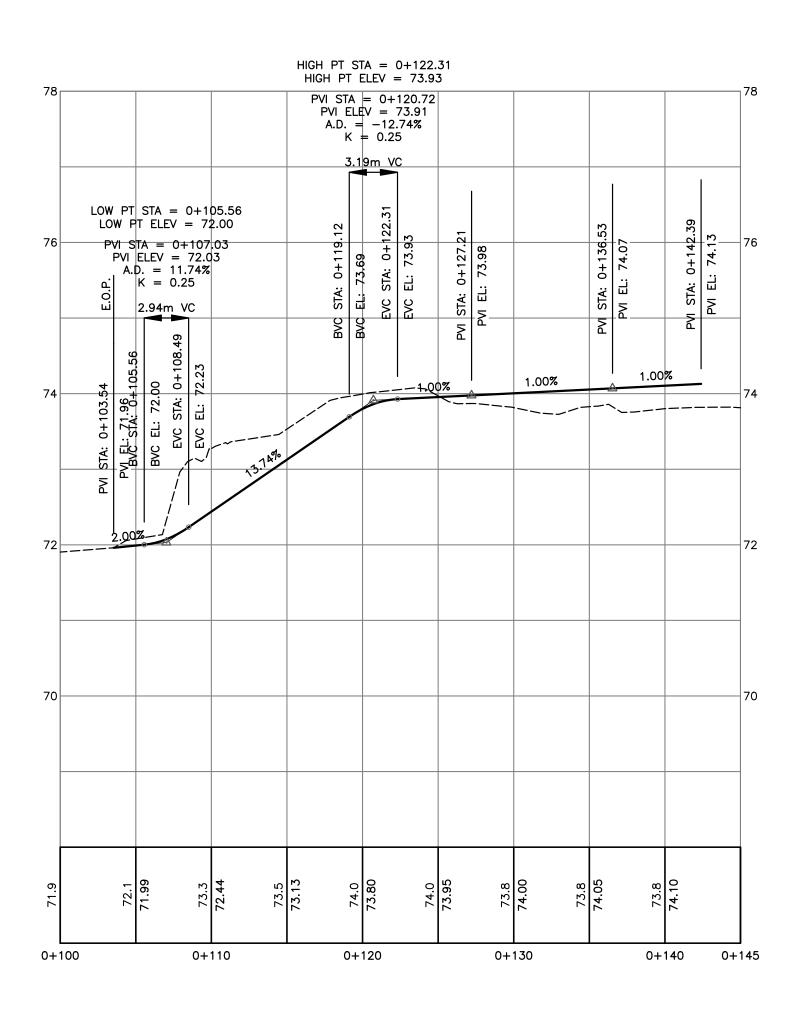


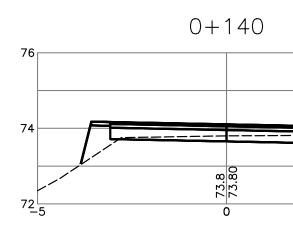


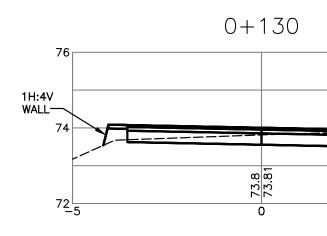
	CONTRACTOR TO VERIFY & LOCATE EXISTING MAINS & SERVICE CONNECTIONS & NOTIFY THE ENGINEER OF ANY DISCREPANCIES PRIOR TO BEGINNING CONSTRUCTION				EU	
			Civil E	Engineers &	Project Mar NORTH VANCOUVER E WEBSITE: W	nagers BC, V7P1R2
EX Contraction of the second sec						
			LEGAL LINE EASMENT WATERMAIN SANITARY STORM HYDRO TEL STREETLIGH GAS			TO BE REMOVED
TO THE REAL PROPERTY OF THE RO			FIRE HYDRA GATE VALVE AIR VALVE REDUCER INSPECTION CATCHBASIN CAP MANHOLE POWER POL STREETLIGH			
Ka EX. 150 SAW			client	MATT	GIFFEN	
					REERY AVEI COUVER, BC	
				KEY	PLAN	
		-				
		-	2 17/02/02 1 16/10/07		PER DWV COMMENT	
			AT ALL TIMES ENGINEERING DIS engineer of r	S REMAIN THE EXCLUSI G LTD. AND CANNOT BE TRIBUTED WITHOUT WRI © 2016 CREUS ENGINE record F.M.C.	ERING LTD. scales hor: 1:250	chk'd current rev. # 2 vert:
NOT	FOR CONSTRUC		designed by drawn by date	A.F.G. A.F.G. 2016-04-26	file no. 1511 drawing no. KEY	

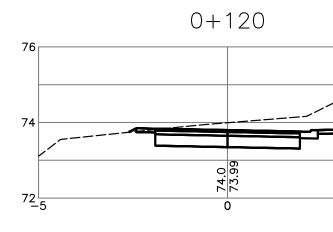


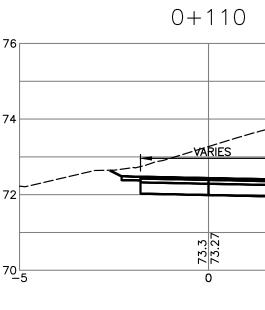












SECTIONS 1:100

-<u>1</u>72

<u>-</u>270

CONTRACTOR TO VERIFY & LOCATE EXISTING MAINS & SERVICE CONNECTIONS & NOTIFY THE ENGINEER OF ANY DISCREPANCIES PRIOR TO BEGINNING CONSTRUCTION

LEGEND

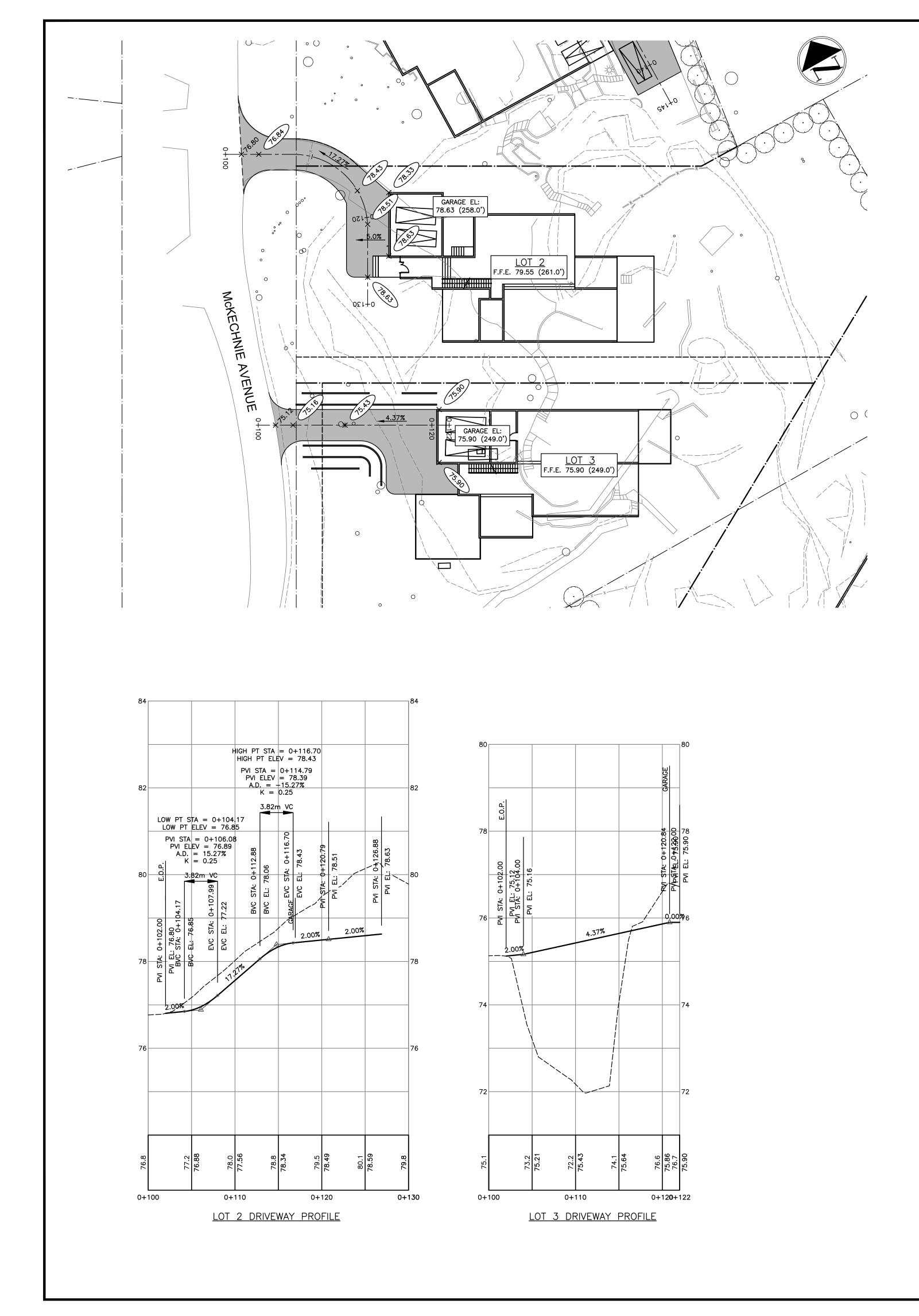
+12.34 EXISTING ELEVATION + 12.34 PROPOSED ELEVATION

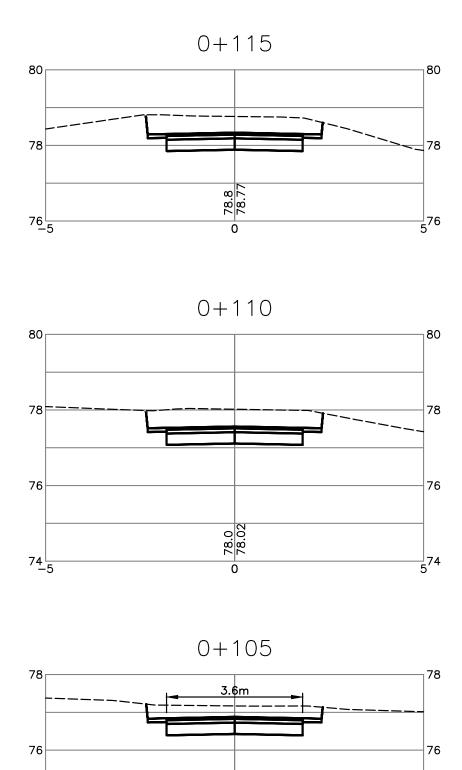
C	[R]	EU	S
Civil E	ngineers &	Project Ma	nagers
	DRAWING	GLEGEND	
	EXISTING		TO BE REMOVED
LEGAL LINE EASMENT WATERMAIN			
SANITARY STORM HYDRO TEL STREETLIGHT			
GAS			
FIRE HYDRAN GATE VALVE	X	×	REMOVED
AIR VALVE REDUCER INSPECTION (CATCHBASIN CAP	(STD/SI) ⊠/⊟		
MANHOLE POWER POLE STREETLIGHT			
approved			
client	MATT	GIFFEN	
_		REERY AVE COUVER, BO	_
title			
		VORKS RIVEWAY	
2 17/02/02			
1 16/10/07 no. (y/m/d)		SUBDIVISION PERM	chk'd
AT ALL TIMES ENGINEERING DISTR	REMAIN THE EXCLUSIV		s rev. #
engineer of re		scales hor: 1:250	vert: 1:50
designed by drawn by	A.F.G.	file no. 151	10
Grawn Dy	A.F.G.	drawing no.	

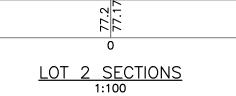
R-1

2016-04-26







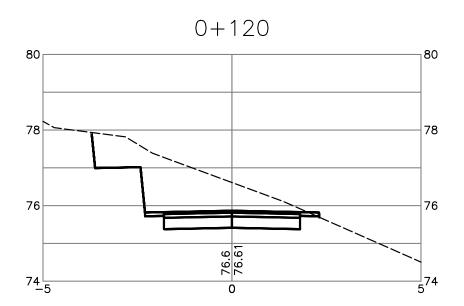


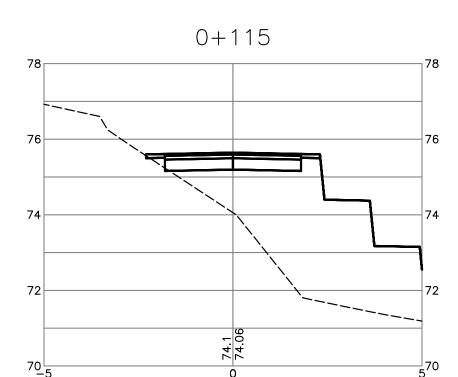
74∟ -5

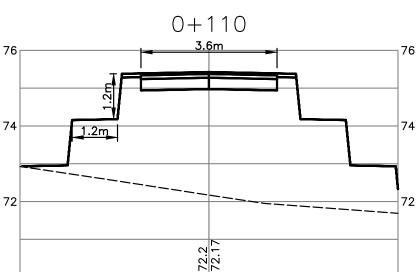
CONTRACTOR TO VERIFY & LOCATE EXISTING MAINS & SERVICE CONNECTIONS & NOTIFY THE ENGINEER OF ANY DISCREPANCIES PRIOR TO BEGINNING CONSTRUCTION

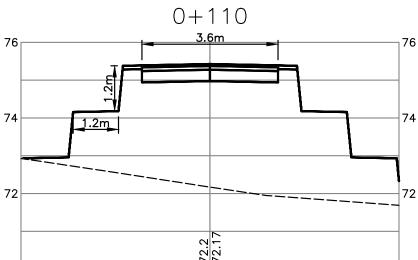
LEGEND

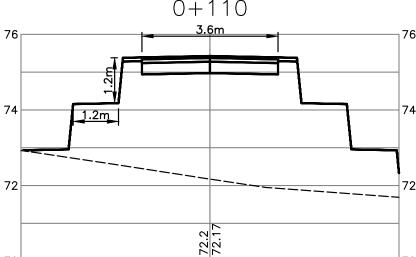
+12.34	EXISTING ELEVATION
+ 12.34	PROPOSED ELEVATION

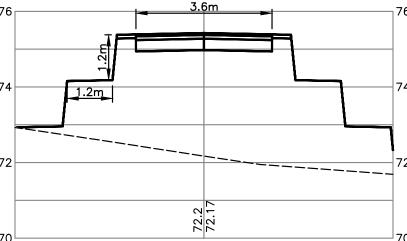




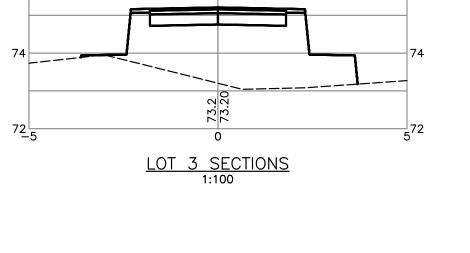








0+105

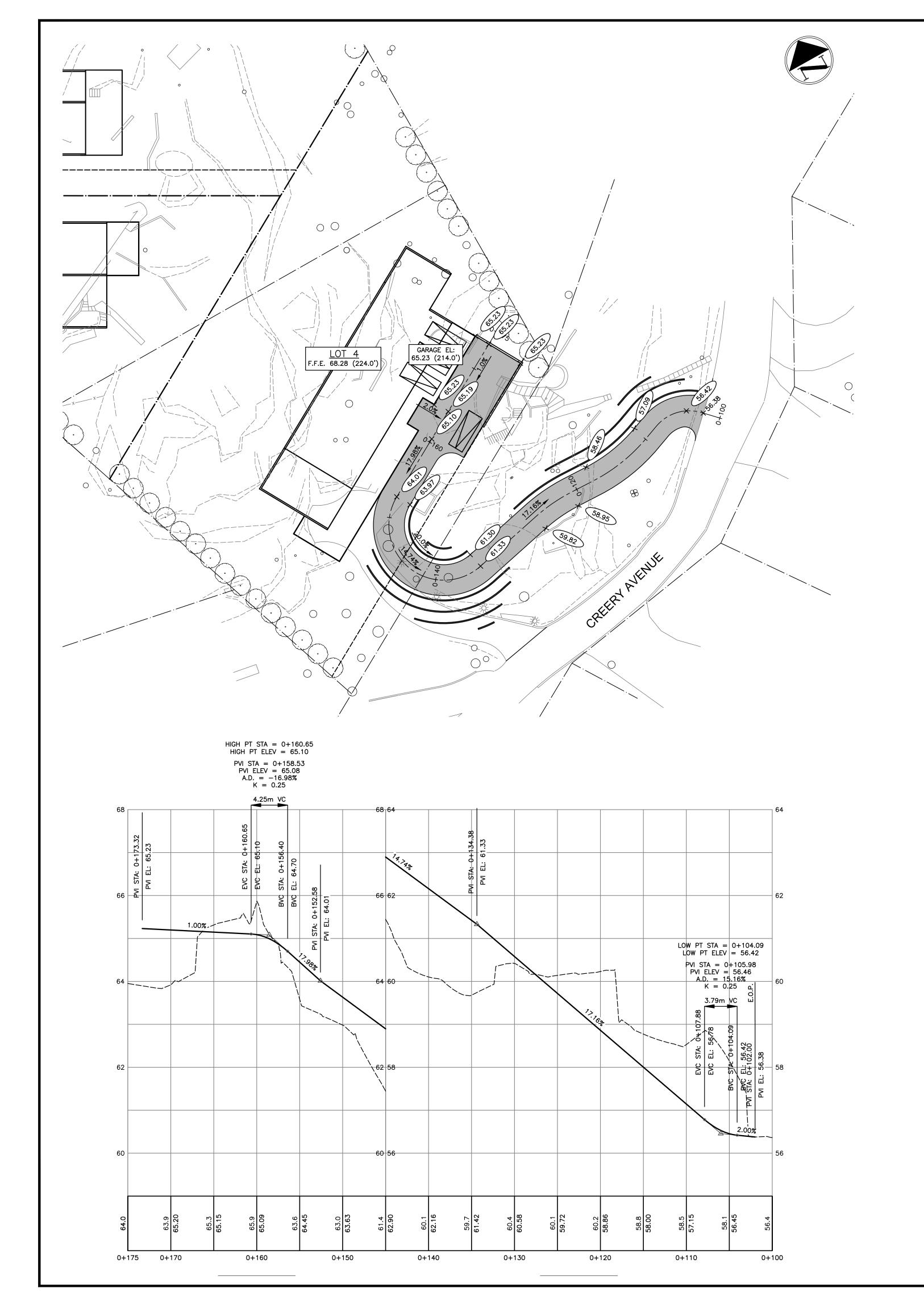


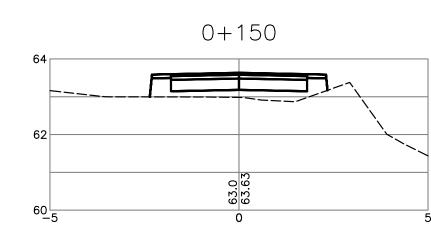
	igine	eeri	nc
Civil Er	ngineers & F	Project Ma	nager
PH: 604-987-9		WEBSITE: W	
	DRAWING	PROP.	TO BE REMOVE
LEGAL LINE EASMENT WATERMAIN SANITARY STORM HYDRO			
TEL STREETLIGHT GAS			TO BE
FIRE HYDRANT GATE VALVE AIR VALVE REDUCER INSPECTION CH	D @ X	PROP. ▼ ■ □	REMOVE ⊠ © □
CATCHBASIN (S CAP MANHOLE POWER POLE STREETLIGHT	STD/SI) C C C C C C C C C C C C C		
approved			
client			
Chern	MATT G	IFFEN	
project			
	ECHNIE/CR		
	EST VANC	,	
	/EST VANC		
₩ title	ROADW	ORKS	,
₩ title	ROADW	ORKS	,
₩ title	ROADW	ORKS	,
₩ title	ROADW OT 2 & 3 D	ORKS	
Vittle	ROADW OT 2 & 3 D	ORKS	

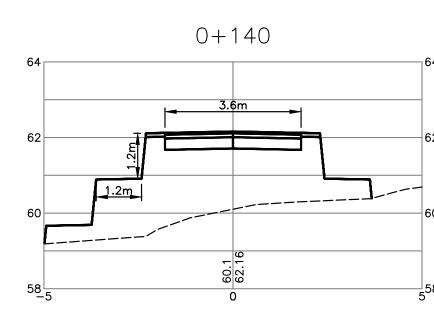
R-2

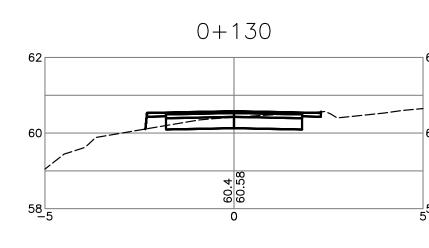
2016-04-26

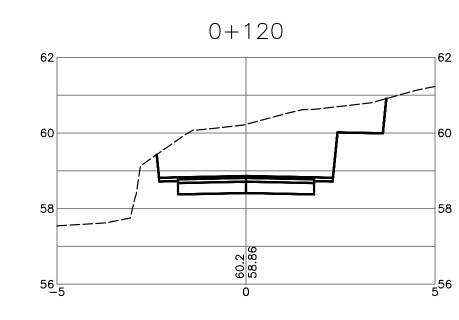
NOT FOR CONSTRUCTION

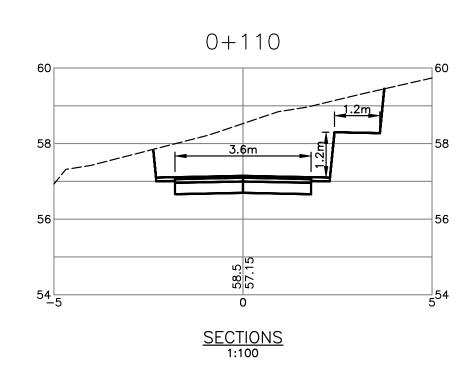












CONTRACTOR TO VERIFY & LOCATE
EXISTING MAINS & SERVICE
CONNECTIONS & NOTIFY THE
ENGINEER OF ANY DISCREPANCIES
PRIOR TO BEGINNING CONSTRUCTION

C	R	EU	5
Er	ngin	eerir	ng
	01 16TH ST WEST, N	Project Mar	C, V7P1R2
<u> </u>	DRAWING	PROP.	TO BE REMOVED
LEGAL LINE EASMENT WATERMAIN SANITARY STORM	 		
HYDRO TEL STREETLIGHT GAS			
FIRE HYDRAN	EXISTING	PROP.	TO BE REMOVED
AIR VALVE REDUCER INSPECTION C CATCHBASIN (CAP	© ⊐ HAMBER °		
MANHOLE POWER POLE STREETLIGHT approved	-\$- -\$- -8-		- - - - - - - - - - - - - - - - - - -
client			
	MATT	GIFFEN	
_		REERY AVEN OUVER, BC	-
title			
	_	VORKS	
	LOT 4 DF	RIVEWAY	
2 17/02/02	REVISED AS F	PER DWV COMMENTS	S AFG
1 16/10/07	ISSUED FOR S	SUBDIVISION PERMIT	
AT ALL TIMES I ENGINEERING L	SERVED. THIS DRAWING REMAIN THE EXCLUSIVI	revision AND DESIGN ARE, AND E PROPERTY OF CREUS JSED, REPRODUCED OR TEN CONSENT.	chk'd current rev.# 2
engineer of re	2016 CREUS ENGINEE	RING LTD. scales hor: 1:250	
designed by drawn by	A.F.G.	file no. 1511	0
date	A.F.G. 2016-04-26	drawing no. R-3	

NOT FOR CONSTRUCTION